

Equinor California Offshore Wind Project

Agency Communications Plan



September 2023

Photo: Ole Jørgen Bratland - Equinor

Revision Summary

Rev	Date	Prepared by	Approved by
0	9/2023	Tetra Tech	Equinor

Description of Revisions

Rev	Page	Section	Description
0	All	All	Initial draft of ACP

TABLE OF CONTENTS

TABLE	E OF CO	NTEN	۲S	Π
FIGUR	ES			Π
APPEN	JDICES			Π
ACRO	NYMS A	ND AB	BREVIATIONSI	V
1.0	INTRO	DUCTI	ON	. 1
2.0	AGEN	CY CON	AMUNICATIONS PLAN	. 3
3.0	GOALS	S AND (CORE ENGAGEMENT VALUES	. 4
4.0	EQUIN	JOR WI	ND'S AGENCY LIAISON	. 4
5.0			KEHOLDERS	
6.0	ENGA 6.1 6.2 6.3 6.4	Points o 6.1.1 6.1.2 6.1.3 6.1.4 6.1.5 Engage Coordin	JT STRATEGIES AND TOOLS of Engagement. Marine Surveys Pre-project Seafloor Characterization and Surveys Permits, Approvals, and Consultations Design and Siting Construction, Operations, and Decommissioning ment Best Practices mation of Engagement Across Leases rs Introductory Meetings Required or Recommended Meetings Informal Consultations	. 6 . 7 . 8 . 8 . 9 . 9 . 9 10 10 11 11 11
	6.5 6.6 6.7 6.8	Informa Military Indicate	Website and Resources ation and Data Sharing Notifications	11 12 12 12
		6.8.1 6.8.2 6.8.3	Agency Meeting Tracker Progress Reports Additional Notifications and Reports	13

FIGURES

Figure 1	California Lease Area Information	1
Figure 2	Equinor's Outreach and Engagement Values	4
Figure 3	Equinor Points of Engagement with Agencies	7

APPENDICES

Appendix A	Agency Points of Contact
------------	--------------------------

- Appendix B Permitting Table
- Appendix C Example Agency Meeting Tracker

Acro	onym	Definition
ACP		Agency Communications Plan
BOEM		Bureau of Ocean Energy Management
COP		Construction and Operations Plan
EIR		Environmental Impact Report
EIS		Environmental Impact Statement
Lease Area	а	Area covered by Lease OCS-P 0653
NOAA		National Oceanic and Atmospheric Administration
NOAA Fish	neries	NOAA National Marine Fisheries Service
NOI		Notice of Intent
POI		Point of Interconnection
Project		Equinor California Offshore Wind Project
SAP		Site Assessment Plan
USACE		United States Army Corps of Engineers
USCG		United States Coast Guard
USEPA		United States Environmental Protection Agency
USFWS		United States Fish and Wildlife Service

ACRONYMS AND ABBREVIATIONS

1.0 INTRODUCTION

Equinor Wind US LLC (Equinor) was assigned Renewable Energy Lease Area OCS-P 0653 provisionally in December 2022 by the U.S. Bureau of Ocean Energy Management (BOEM) through a competitive lease auction process. Equinor is an international energy company, headquartered in Stavanger, Norway. Equinor is developing projects and has operations in over 30 countries—including four in the United States—and approximately 22,000 employees worldwide. With an extensive portfolio of offshore wind, oil, and gas facilities developed over its 50-year history, Equinor has a proven track record of successfully developing large-scale energy projects in some of the most challenging marine environments around the word.

The online lease auction—the first ever on the Pacific Coast—was held in a series of rounds and allowed qualified offshore wind developers to bid five lease areas (**Figure 1**). The Lease was finalized on May 17, 2023 and went into effect as of June 1, 2023. The Lease Area is in the Central Coast region off the coast of Morro Bay. The Lease Area covers 80,062 acres (324 km²) and is located approximately 60 statute miles (52 nautical miles, 96.5 kilometers) from Morro Bay Harbor Entrance, and approximately 26 statute miles (23 nautical miles, 42 kilometers) off the California coast (see Error! Reference source not found.). The Lease Area has water depths that range from approximately 1,970 feet to 3,937 feet (600 meters to 1,200 meters) and is estimated to have the capacity to generate over 2 gigawatts of electricity.

Equinor proposes to construct, own, and operate the California Offshore Wind Project (the Project). When developed, the Project will contribute to the Biden Administration's goal of deploying 30 gigawatts of offshore wind by 2030 and California's goal of producing 100 percent of electricity from clean energy sources by 2045.¹

Provisional Winners of the California Lease Areas, \$757,100,000 in High Bids		
OCS-P0561	RWE Offshore Wind Holdings, LLC	\$157,700,000
OCS-P0562	California North Floating LLC	\$173,800,000
OCS-P0563	Equinor Wind US LLC	\$130,000,000
OCS-P0564	Central California Offshore Wind LLC	\$150,300,000
OCS-P0565	Invenergy California Offshore LLC	\$145,300,000
	ireau of cean Energy Management	

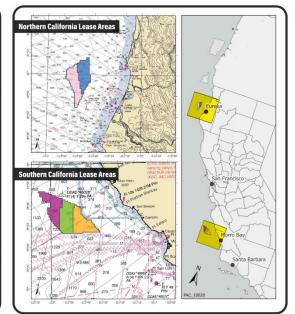


Figure 1

California Lease Area Information

¹ <u>https://www.whitehouse.gov/briefing-room/statements-releases/2022/09/15/fact-sheet-biden-harris-administration-announces-new-actions-to-expand-u-s-offshore-wind-energy/ and <u>https://www.energy.ca.gov/programs-and-topics/topics/renewable-energy/offshore-renewable-energy</u></u>

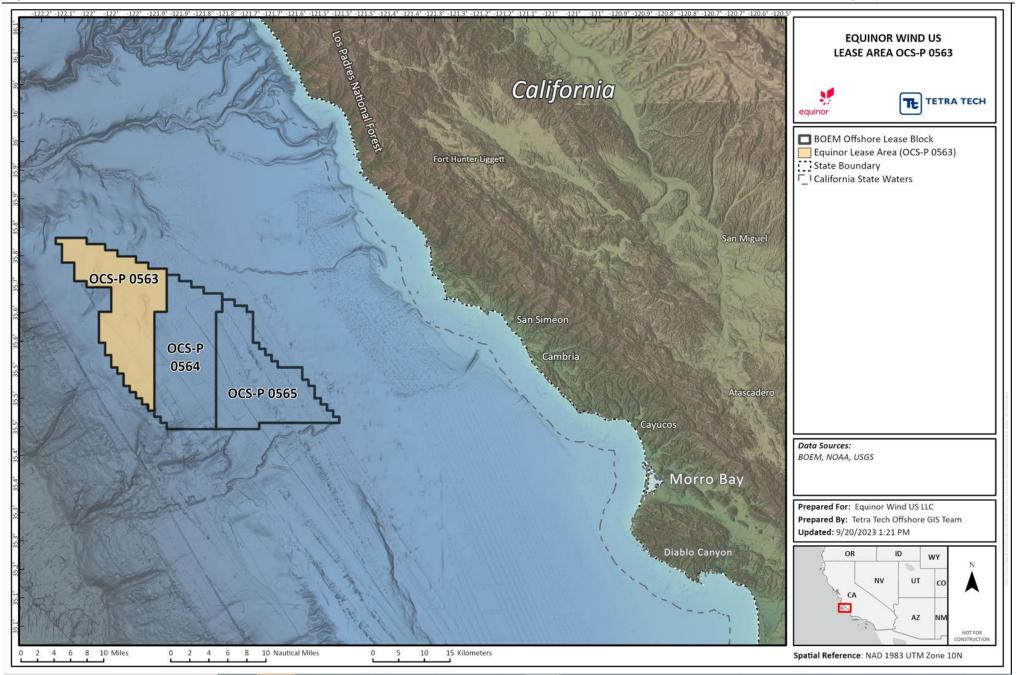


Figure 2 Equinor California Offshore Wind Project Wind Lease Area (OCS-P 0653)

2.0 AGENCY COMMUNICATIONS PLAN

This Agency Communications Plan (ACP) describes the Project approach, methodology, and strategy to engage with federal, state, and local agencies with authority related to the Project during the planning, development, construction, operations, and decommissioning phases of offshore windfarm development. The document is intended to describe the general approach for communication with the agencies and is expected to be a "living document", which evolves with the advancement of the project. Separate communications plans have been developed for Native American Tribal and fisheries stakeholders to adhere with Lease Stipulation 3.1.3 and 6.2, respectively.

The ACP outlines how the Project will share information with key agency stakeholders. It provides a description of the tools that will be used and engagement philosophy of the Project. The ACP does not detail communications required by environmental processes such as California Environmental Quality Act (CEQA) and National Environmental Policy Act (NEPA) or as required by permitting agencies. The ACP does not detail final mitigation measures associated with potential impacts, as those mitigation measures will be listed in the environmental impact statement (EIS), environmental impact report (EIR), and any agency permits that are issued, and will be included in any mitigation plans or agreements determined to be necessary in the future.

This ACP is provided in accordance with Lease OCS-P 0653 Stipulation 3.1.3:

3.1.3 Agency Communications Plan (ACP): The Lessee must develop a publicly available ACP that describes the strategies that the Lessee intends to use for communicating with Federal, state, and local agencies (including harbor districts) with authority related to the Lease Area and should outline specific methods for engaging with and disseminating information to these agencies. The purpose of the ACP is to ensure early and active information sharing, focused discussion of potential issues, and collaborative identification of solutions in order to improve the quality and efficiency of various agency decision-making processes, and to promote the sustainable development of offshore wind energy projects. The ACP must include the contact information for an individual retained by the Lessee as its primary point of contact with agencies, (i.e., an Agency Liaison). The ACP should include detailed information and protocols for regular engagement with permitting, planning, and resource agencies including, but not limited to, the types of engagement activities (e.g., one-on-one meetings, interagency meetings, (open information sharing meetings, etc.); the frequency of proposed engagements/meetings (e.g., monthly, quarterly, bi-annually, annually, etc.); meeting locations and/or virtual platforms; and contact information (e.g., telephone numbers, email addresses, etc.).

The Lessee must provide the ACP to the Lessor and other permitting, planning, and resource agencies with authority related to the Lease Area for review and comment and host a meeting with the Lessor and all interested agencies to discuss the ACP. The Lessee must provide the ACP and host the meeting within 120 days of the Lease Effective Date. The Lessee may request the Lessor extend the 120-day deadline and meetings may include multiple agencies. The Lessee must invite agencies with planning and/or permitting roles and/or resource expertise to participate in the ACP. The Lessee should request that the agency designate a primary point of contact for communicating with the Lessee. If an agency states in writing to the Lessee or Lessor that it does not wish to participate in the ACP, the Lessee need no longer include that agency in ACP communications and must document this change in the ACP. If an agency does not respond to outreach from the Lessee, the Lessee will continue to invite the agency to participate in ACP engagement opportunities until the agency's regulatory authority or the need to communicate with that agency. Any subsequent revisions to the ACP resulting from engagement with participating agencies must be submitted to the Lessor with supporting documentation.

This living document will be expanded, refined, and updated with ongoing feedback from federal, state, and local agencies with regulatory authority over the Project. Equinor's experience with agency coordination and collaboration on the Empire Wind and Beacon Wind projects informed the development of this ACP. In addition, the ACP has and will continue to be guided by input and experience from federal and state agencies who have met with the Project thus far. It is expected that this document will be evaluated and updated quarterly but will be reevaluated as the Project continues.

3.0 GOALS AND CORE ENGAGEMENT VALUES

Equinor recognizes the importance and advantage of building strong working relationships with federal, state, and local agencies. Equinor's overarching goals when interfacing with agencies are to:

- Understand each agency's jurisdictions, mandates, and regulatory authority,
- Demonstrate compliance,
- Commit to stewardship of the environment and develop the Project responsibly, and
- Communicate collaboratively cand share knowledge.

Figure 2 shows Equinor's core agency outreach and engagement values through our commitments to communication, coordination, and collaboration:

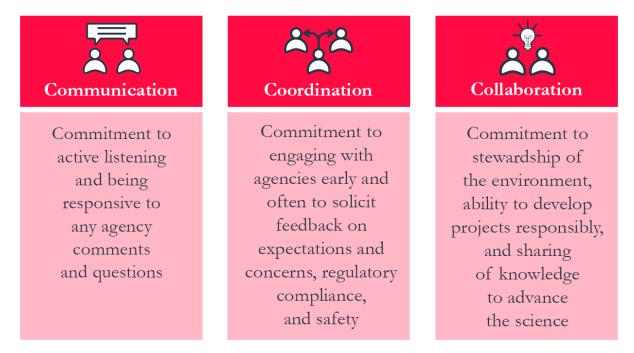


Figure 2 Equinor's Outreach and Engagement Values

4.0 EQUINOR WIND'S AGENCY LIAISON

An important part of successful outreach and communication is the establishment of an Agency Liaison to serve as the primary point of contact for engagement and information exchange with federal, state, and local agencies. Included in this section of the ACP is a detailed outline of the responsibilities and duties of the Agency Liaison.

Specific responsibilities and duties of the Agency Liaison includes:

- Meeting with relevant agencies to present and obtain input on Construction and Operation Plan (COP) development, surveys, Project siting, permit applications, and support for formal consultation;
- Developing and maintaining an agency contact log;
- Updating federal, state, and local agencies about Equinor's plans and activities;
- Submitting biannual progress reports that document outreach completed during the previous sixmonth period and upcoming scheduled outreach;
- Communicating with agencies expeditiously on any compliance issues or incidents associated with conditions of the lease, permits, and approvals; and
- Developing and updating the ACP and continually working to facilitate communication with federal, state, and local agencies.

Equinor's Primary Agency Liaison designate is:

Patrick Tennant, Director California Permitting pten@equinor.com (714) 873-0953

Equinor recognizes that there may be times when the primary Agency Liaison is unavailable. Equinor's Secondary Agency Liaison designate is:

Julia Lewis, Head of Permitting - Americas julew@equinor.com (617) 217-1430

5.0 AGENCY STAKEHOLDERS

Equinor is communicating with and will be regularly updating federal, state, and local agencies with regulatory authority related to the Project. Equinor will also coordinate with resource agencies as needed.

Anticipated federal agencies that Equinor will communicate with on a regular basis include:

- BOEM
- Bureau of Safety and Environmental Enforcement (BSEE)
- Department of Defense (DoD)
- Federal Aviation Agency (FAA)
- National Oceanic and Atmospheric Administration (NOAA) including National Marine Fisheries Service (NOAA Fisheries) and Integrated Ocean Observing System (IOOS)
- U.S. Army Corps of Engineers (USACE)
- U.S. Coast Guard (USCG)
- U.S. Environmental Protection Agency (EPA)
- U.S. Fish and Wildlife Service (USFWS)

Equinor also expects to coordinate with stakeholders at the following state and local agencies:

• California Coastal Commission (CCC)

- California Department of Fish and Wildlife Service (CDFW)
- California Energy Commission (CEC)
- California Environmental Protection Agency (CalEPA)
- California Natural Resources Agency
- California State Lands Commission (CSLC)
- City of Morro Bay
- San Luis Obispo County
- Port San Luis

A list of expected agency points of contact is provided in Appendix A. The list will evolve to include any other applicable state and local agencies once the locations of potential points of interconnection (POIs) and landfall are identified. The list will also be updated and refined as the Project develops and agency contacts change.

Equinor will continue to provide information on the ACP and related activities to an agency unless the agency sends written notification to Equinor stating that it does not want to participate in the ACP. At that point, Equinor will remove that agency from the list of contacts in the current version of the ACP. Equinor will continue to invite an agency to participate in ACP-related meetings and other engagement activities until otherwise instructed. Equinor will continue to engage with regulatory authorities as it pertains to permitting requirements even if the agency opts out of ACP participation.

6.0 ENGAGEMENT STRATEGIES AND TOOLS

6.1 Points of Engagement

Equinor will engage with federal, state, and local agencies throughout the development, construction, operations, and decommissioning phases of the Project on surveys, permits and approvals, Project design and siting, and construction and operations compliance. See **Figure 3** for an overview of planned points of engagement with agencies.

Please note that the AB 525 Offshore Wind Permitting Roadmap is still under development by the California Energy Commission at the time of this draft ACP. The roadmap will identify ways to streamline offshore wind permitting including timelines, milestones, and agencies with which to coordinate. The roadmap is also expected to provide guidance for engagement. Equinor will also adhere to the recommendations once the roadmap is finalized and released.

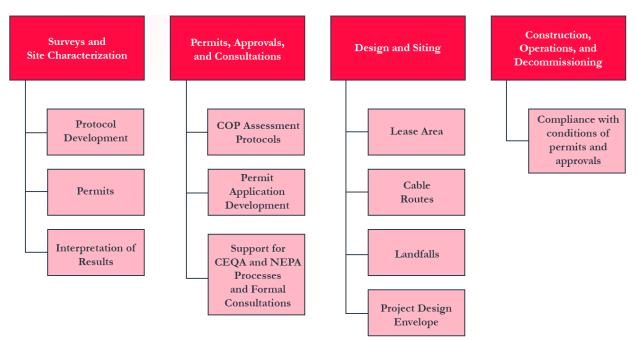


Figure 3 Equinor Points of Engagement with Agencies

6.1.1 Marine Surveys

Equinor will conduct a wide range of marine surveys from geophysical and geotechnical to benthic to pre-, during, and post-construction surveys (e.g., fisheries pre-and post-construction surveys). Equinor has and will continue to coordinate with applicable agencies early in the process on protocol development that will include, for example, benthic survey protocols. Equinor will submit a survey plan to BOEM for review within 90 days of survey commencement activities.

In addition, Equinor will consult with state agencies such as the CCC and the CSLC to ensure that data collected will be suitable for CEQA analysis and permitting needs. Equinor will coordinate with wildlife resource agencies including CDFW to determine potential monitoring needs. Equinor will share survey results and collaborate with the agencies on interpretation of results.

The site characterization activities will include survey vessels working in the Lease Area and along potential export cable routes gathering geophysical and geotechnical data to inform COP assessments and Project engineering. During this phase, Equinor will coordinate with permitting and approval agencies (e.g., BOEM, NOAA, USACE, and relevant state and local agencies) and Tribes early in the process to receive comments and/or obtain approvals for site survey activities and present results.

Further details on communications with Native American Tribes and fisheries are included in the Native American Tribal and Fisheries communications plans.

In summary, to accomplish these communication objectives, Equinor will:

- Prepare survey plans and applicable permit applications early in the process;
- Coordinate meetings with agencies;
- Respond to comments received; and
- Comply with permit, approval, and lease conditions during survey activities.

6.1.2 Pre-project Seafloor Characterization and Surveys

Each survey plan will include any proposed physical, biological, and/or cultural resources surveys in support of the submission of a site assessment plan (SAP) or COP. Prior to the submittal of survey plan(s), Equinor will share a draft of the plan to permitting agencies who will use the data during the analysis of the Project and/or for permitting purposes as per Lease Stipulation 2.2. Equinor will seek input to the survey plan(s) to ensure data collected will meet future analysis needs, as necessary.

Equinor will invite the necessary local, state, and federal agencies if individually requested and as required by BOEM. During applicable survey meetings, Equinor will provide a list of surveys, methodologies, objectives, and expected timelines.

6.1.3 Permits, Approvals, and Consultations

The purpose of agency communication during the permitting phase is to support the design of the Project and obtain necessary federal, state, and local permits to support the construction and operation of the Project. Equinor will coordinate with federal, state, and local agencies on a host of environmental and socioeconomic assessments to be include in the COP from benthic to coastal analysis to marine mammals and archaeology to wetlands. Equinor will work closely with BOEM and other agencies during COP development to ensure that our assessments include the information required to meet Project review needs.

Specifically, BOEM requires Equinor to host two meetings focused on the COP. First is a pre-COP meeting where Equinor will share the tentative schedule through COP submittal. Equinor will also provide a high-level description of Lease Area development. Agency participants will have the opportunity to provide feedback on the schedule and high-level plan and input into any potential areas and resources of concern. This meeting will be held at least one year prior to COP submission. Equinor will invite all anticipated federal and state cooperating agencies, as well as potential Tribes, to share the tentative schedule through COP submittal.

Next is the COP overview meeting. Equinor will invite the same attendees from the pre-COP meeting. Held approximately one month after the COP is submitted, Equinor will:

- Share information on the Project design envelope, layout, offshore export route(s), nearshore cable route(s), landfall(s), and POIs;
- Provide a summary of deconfliction efforts and how feedback from agencies, Tribes, and other stakeholders was incorporated;
- Summarize how the Project changed from early planning to COP submittal; and
- Provide an overview of proposed avoidance, minimization, mitigation, and monitoring measures.

Equinor will also continue to engage with agencies on a wide range of permits, approvals, and consultations. This includes coordinating during the early stages of permit application development to understand required information needs.

Finally, Equinor will support BOEM with data and assessments needed for their Section 7 and Section 106 consultations. See Appendix B for a list of potential permits approvals and consultations with federal and state agencies at the time of this report. Equinor is considering several possible POIs in California and the list of state permits and local permits will be further developed based on project siting and design and location of POIs, landfall(s), and onshore routing.

6.1.4 Design and Siting

Equinor will engage with agencies upon the development of Project designs and layouts for the Lease Area and cable route(s). For example, Equinor will meet with USCG early in the process to understand potential siting/navigation constraints, port availability, and capacity issues and meet with USACE to minimize interference with civil works projects.

BOEM recommends that Equinor host three preliminary design meetings, with the first meeting occurring as early as possible, the second being held at least six months prior to COP submission, and third approximately three to four months prior to NOI. Equinor will invite representatives from federal and state agencies, as necessary, to each design meeting.

- Wind Turbine Generator Layout(s), Offshore Export Cable Route(s), and Landfall(s), and Resource Concerns: Equinor will share preliminary layouts, export cable route(s), and landfall(s). Equinor will share any site selection considerations and constraints identified up until the point of the meeting. Attendees will provide feedback on the layout(s), route(s), and landfall(s) and provide alternative considerations.
- PDE, Onshore Cable Route(s), POIs, and Supporting Onshore Infrastructure: The second meeting will focus on the proposed PDE, onshore route(s), and onshore infrastructure. Equinor will share updated maps and discussion on how agency feedback was considered. Equinor will also discuss proposed technologies and any identified constraints.
- **Confirming PDE for NOI:** The last design meeting focuses on the PDE. Equinor will provide an update on the PDE and overview of revisions from the initial PDE meeting.

6.1.5 Construction, Operations, and Decommissioning

During these phases of the Project, Equinor will work with agencies to develop monitoring plans and ensure compliance with conditions of permits and approvals. The construction and operations engagement activities include keeping agencies informed about the construction schedule, activities, and any potential impacts on compliance with agency permits and approval conditions, lease stipulations, and regulations.

For decommissioning, Equinor expects to follow guidance established by BSEE at that time. As of the time of this report, Equinor will send a notice to BSEE after the decommissioning application has been approved. This will occur at least 60 days before decommissioning activities begin.

To accomplish these communication objectives, Equinor will:

- Share information about construction activities including the schedule with agencies via email notices and the Project website,
- Prepare compliance plans to be shared with agencies,
- Develop mechanisms for updating agencies on compliance with conditions and share monitoring and other data collected to comply with the conditions, and
- Meet with agencies on an as-needed basis to share information.

6.2 Engagement Best Practices

Equinor follows best practices to support successful agency outreach and engagement throughout the development of the Project. These best practices include the following actions:

- Be aware of agency resource constraints. Schedule meetings with agencies when there is input needed, information to share, at their request, or to meet regulatory requirements. Work with BOEM to determine appropriate meeting invitees and to schedule meetings that best accommodate schedules.
- Distribute meeting materials in advance of meeting, as applicable. Provide a notetaker for the meetings. Respond to comments and action items in a timely manner following meetings.
- Be engaged early. Schedule early engagement with agencies so they can become familiar with the Equinor Project and team, provide any guidance on early-stage actions, and identify how their agency would like to remain engaged with the Project in the future.
- Be informed and prepared. Demonstrate an understanding of each agency's jurisdictions, mandates, regulatory authority, guidelines and processes. Customize information to meet agency expectations and needs.
- Be outcome driven. Develop defined goals for meetings and follow up with action items.
- Be responsive. Address agency comments completely and in a timely manner. Listen to agency concerns to understand their interests.
- Be transparent. Share information and concerns with agencies.
- Be proactive. Develop solutions that can satisfy both agency and Equinor interests.
- Be flexible. Identify multiple ways to a desired outcome and adapt approaches to address emerging issues and concerns in different ways.
- Be committed. Demonstrate a long-term commitment to stakeholder engagement and allocating resources to support strong engagement with agencies.
- Be accessible. Attend agency stakeholder meetings to help Equinor gather information and input from stakeholders.

6.3 Coordination of Engagement Across Leases

Equinor welcomes the opportunity to coordinate with other Morro Bay offshore wind lessees. Morro Bay lessees have been engaging with one another in and are committed to continually seek opportunities for collaboration to reduce burdens on resource-limited agencies and stakeholders. Equinor will work together with other lessees to identify innovative avoidance, minimization, mitigation, and monitoring measures based on lessons learned in the industry both domestically and globally. Equinor will seek opportunities to meet as a group on select topics to reduce the need for individual meetings with agencies, as was done recently with BOEM on the New York Bight Programmatic EIS.

Equinor will seek to meet jointly in other forums and/or request joint Morro Bay presentations/agenda items at various working group and stakeholder meetings to reduce the need for individual presentations. Equinor will work together with other lessees to coordinate port hours so that fishers have consolidated, rather than dispersed, times to discuss issues with the leaseholders. Finally, Equinor will participate together with other lessees in BOEM convenings of Native American Tribes. Equinor welcomes suggestions from agencies on how to best coordinate with other lessees.

6.4 Meetings

Equinor will utilize in-person and virtual meetings as the primary engagement platforms for agencies. Virtual meetings will be the preferred platform for engagement to support accessibility and flexibility in scheduling. Virtual closed captioning will be made available to support accessibility, if requested. Equinor will prepare an agenda and as needed a slide deck, protocol, or other materials to share with agencies before a meeting to efficiently disseminate information and form the basis of a productive conversation.

Where possible, Equinor will partner with other lessees to minimize the number of meetings with agencies.

6.4.1 Introductory Meetings

The purpose of introductory meetings is for the Agency Liaison to meet representatives from regulatory and resource agencies. Equinor held introductory meetings with several agencies individually. In addition, Equinor held initial interagency meetings in September 2023 to share preliminary Project information and solicit feedback on engagement strategies with a larger group of key agencies.

In addition, Equinor plans to continue to meet individually with agencies to develop a trusted and efficient relationship between the Equinor team and agencies to understand their potential concerns and critical points of engagement with agencies. At these early-stage meetings, Equinor also plans to discuss permits/approvals for upcoming geophysical, geotechnical, and benthic surveys; Lease Area and export cable route siting; and/or COP assessment protocols.

6.4.2 Required or Recommended Meetings

The purpose of required or recommended meetings is to coordinate with agencies as mandated to support Project compliance throughout development and beyond. For example, some prescribed meetings are detailed in BOEM lease stipulations, BOEM's *Final Information Needed for Issuance of a Notice of Intent (NOI) Under the National Environmental Policy Act (NEPA) for a Construction and Operations Plan (COP)* described in the previous section, and within the NEPA Section 106 process. Equinor will engage agencies and follow all prescribed timeframes of engagement, such as for pre-survey and pre-application meetings.

6.4.3 Informal Consultations

Informal consultations are intended to solicit agency feedback during planning phases and beyond. The purpose of these meetings is to support Project compliance and align Project activities with agency best practices, guidance, and recommendations as applicable. Informal consultations will occur at the convenience of the pertinent agency as is recommended or is useful to agencies and/or to address specific concerns.

6.4.4 Interagency Meetings

It is anticipated that Equinor will hold an interagency meeting up to once a year. Interagency meetings will be used for Project updates and knowledge sharing activities when there are high-level meetings that benefit multiple agencies. In addition, this will include, a summary of project design updates based on stakeholder and Tribal input, as necessary.

Appendix C will serve as the agency meeting tracker that will capture the schedule of past and upcoming meetings with agencies, meeting frequency, and meeting notes.

6.5 **Project Website and Resources**

Equinor will establish a website to serve as a central source of information for the Project. The website will be similar to Empire Wind's website² to cover the most up-to-date Project information, an overview, fact sheets, community benefits and engagement information, environmental and sustainable impacts, news releases, supplier information, and contact information. The website may also provide an option to sign up for the

² <u>https://www.empirewind.com/</u>

forthcoming Project newsletter. The Project website will be developed and updated during all project phases to ensure that members of the public and agencies can easily find needed information.

Equinor will also develop a Project fact sheet and slide deck to provide basic information and contacts. The fact sheet will be updated when there are pertinent changes such as milestone achievements for the Project. Each slide deck will be tailored to a given agency to ensure information relevant to that agency is shared.

Equinor will also prepare a newsletter for periodic distribution to stakeholders. Stakeholders will opt in to receive information which will cover the most recent Project updates, schedules, and opportunities for engagement.

6.6 Information and Data Sharing

The types of information and data that Equinor will provide to applicable agencies includes but is not limited to:

- Site Assessment Plan;
- Geophysical and geotechnical survey results to support COP review;
- Geophysical and geotechnical plans and permit applications to support surveys;
- COP assessment protocols;
- COP drafts;
- Permit applications to support construction;
- Data and information to support BOEM's agency consultations;
- Project design envelope siting plans for Lease Area, export cable routes, and onshore facilities;
- Environmental/wildlife monitoring survey results;
- Numerous monitoring and mitigation plans for construction and operation of the Project; and
- Facility Design Report and Fabrication and Installation Report.

6.7 Military Notifications

As per Section 4 of Lease OCS-P 0653, Equinor and military installations will proactively notify each other of upcoming activities. Section 4.2.5 requires Equinor to establish and maintain early and ongoing communication with appropriate command headquarters to avoid or minimize potential operational conflicts. Likewise, as per Section 4.2.2, military agencies will provide as much advanced notice as possible should Equinor be required to temporarily suspend operations or evacuate.

6.8 Indicators, Metrics, and Reports

6.8.1 Agency Meeting Tracker

An agency contact list that identifies the agencies and their representatives who may have authority over or have an interest in the Project. Equinor will manage the update of the register as the project progresses and additional agency representatives are identified and added. Sign-in and registration lists gathered during inperson and virtual meetings will also be integrated.

The tracker will be developed capturing agency engagement and will include:

- Agency engaged
- Date of engagement

• Discussion topics

6.8.2 Progress Reports

The biannual progress report will summarize agency engagements over six-month periods. The progress reports will provide an overview of engagement that occurred over the previous six months and detail any upcoming engagements known at the time of the report. Additional requirements, per Lease Stipulation 3.1 Progress Report, will be included biannually.

6.8.3 Additional Notifications and Reports

Lease OCS-P 0653 lists several additional reports and required notifications including but not limited to:

- Discoveries of archaeological resources
- Changes to Equinor contacts and/or contact information
- Communications briefing prior to starting commercial operations
- Annual avian reporting

Appendix A Agency Points of Contact

Agency	Contact
Federal	
Bureau of Ocean Energy	Deanna Meier
Management	deanna.meier@boem.gov
Bureau of Safety and	Bobby Kurtz
Environmental Enforcement	Bobby.Kurtz@bsee.gov
	John Bain
	John.Bain@bsee.gov
	Nathan Sinkula
	Nathan.Sinkula@bsee.gov
Department of Defense	Steve Sample
	steven.j.sample4.civ@mail.mil
Federal Aviation Administration	Cindy Whitten
	Cindy.whitten@faa.gov
National Oceanic and	Lilah Ise (Jennifer goes by Lilah)/ National Marine Fisheries Service
Atmospheric Administration	jennifer.ise@noaa.gov
	Brian Zelenke/ NOAA National Ocean Service Integrated Ocean
	brian.zelenke@noaa.gov
	Paul Michel/ NOAA National Marine Sanctuaries
	paul.michel@noaa.gov
U.S. Army Corps of Engineers	Theresa Stevens
	theresa.stevens@usace.army.mil
U.S. Coast Guard	CDR William George
	William.j.george@uscg.mil
	Capt. Ron Caputo
	Ronald.j.caputo@uscg.mil
	LT Miranda Brumbaugh
	Miranda.E.Brumbaugh@uscg.mil
	Mike Salsman
	Michael.J.Salsman@uscg.mil
	Will Robinson
	william.a.robinson@uscg.mil

Agency	Contact
U.S. Environmental Protection	Po-Chieh (Glen) Ting
Agency	ting.pochieh@epa.gov
	Jessica Montanez
	Montanez.Jessica@epa.gov
	Jason Gerdes
	gerdes.jason@epa.gov
	Christa Cichoski
	<u>Cichoski.Christa@epa.gov</u>
U.S. Fish and Wildlife Service	Scott Johnston
	scott_johnston@fws.gov
	Steve Henry
	steve_henry@fws.gov
	Lilian Carswell
	lilian carswell@fws.gov
	Tracy Borneman
	tracy borneman@fws.gov
	Noelle L. Rayman-Metcalf
	noelle_rayman@fws.gov
State	
California Coastal Commission	Holly Wyer
	holly.wyer@coastal.ca.gov
	Heather McNair
	heather.mcnair@coastal.ca.gov
California Department of Fish	Becky Ota
and Wildlife	becky.ota@wildlife.ca.gov
California Energy Commission	Drew Bohan
	Drew.bohan@energy.ca.gov
	Elizabeth Huber
	Elizabeth.Huber@energy.ca.gov
	Rachel MacDonald
	Rachel.MacDonald@energy.ca.gov
California State Lands	Amy Vierra
Commission	amy.vierra@slc.ca.gov
	Jennifer Mattox
	jennifer.mattox@slc.ca.gov
California State Water	Kathleen Hicks
Resources Control Board	Kathleen.hicks@waterboards.ca.gov
California Natural Resources	Yi-hui Wang
Agency, Ocean Protection Council	<u>yi-hui.wang@resources.ca.gov</u>

Agency	Contact	
California Office of Historical	Jeff Brooke, Associate State Archaeologist	
Preservation	Jeff.brooke@parks.ca.gov	
Local		
City of Morro Bay	Carla Wixom, Mayor	
	cwixom@morrobayca.gov	
	Yvonne Kimball, City Manager	
	ykimball@morrobayca.gov	
	Ted Schiafone, Harbor Director	
	tschiafone@morrobayca.gov	
San Luis Obispo County	Andy Mutziger, Manager, Planning, Monitoring & Grants Division	
	San Luis Obispo County Air Pollution Control District	
	amutziger@co.slo.ca.us	
	Ashley Goldlist, Air Quality Specialist	
	San Luis Obispo County Air Pollution Control District	
	AGoldlist@co.slo.ca.us	
	Susan Strachan, Decommissioning Manger	
	San Luis Obispo County, CA	
	sstrachan@co.slo.ca.us	
	Rebecca Campbell, Assistant County Administrative Officer	
	San Luis Obispo County, CA	
	rcampbell@co.slo.ca.us	
Port San Luis	Suzy Watkins, Harbor Director	
	Port San Luis Harbor	
	SuzyW@portsanluis.com	

Appendix B Permitting Table

Agency	Agency Abbreviation	Permits
Federal		
Bureau of Ocean Energy Management	BOEM	Limited or Commercial Outer Continental Shelf (OCS) Lease; NEPA Lead
Bureau of Safety and Environmental Enforcement	BSEE	30 CFR 285
Federal Aviation Administration	FAA	No Hazard Determination to Air and Navigation
Department of Defense	DOD	Siting Clearinghouse review, Mission Compatibility Evaluation 32 CFR 211
U.S. Fish and Wildlife Service	USFWS	FESA, MBTA, BGEPA, MMPA
National Oceanic and Atmospheric Administration, National Marine Fisheries Service	NMFS	Essential Fish Habitat, Magnuson-Stevens Fisheries Conservation and Management Act; MMPA
U.S. Army Corps of Engineers	USACE	NWP, Individual CWA Section 404 Permit, Section 10 (rivers and Harbors Act)
Environmental Protection Agency	EPA	Clean Air Act (CAA) General Conformity
U.S. Coast Guard	USCG	Private Aids to Navigation Permit (PATON)
Advisory Council on Historic Preservation	ACHP	Section 106; National Historic Preservation Act
State Permits		
California Coastal Commission	CCC	Coastal Zone Management Act (CZMA - Federal Consistency Certification); Coastal Development Permit
California Energy Commission	CEC	N/A
California State Lands Commission	CSLC	State Tidelands Lease; CEQA lead, Geophysical Survey Permit
California Department of Fish and Wildlife	CDFW	CESA (ITP), Lake and Streambed Alteration Agreement (1602)
California Public Utilities Commission	CPUC	Certificate of Public Convenience and Necessity (CPCN); Permit to Construct (PTC)
California Natural Resources Agency, Ocean Protection Council	OPC	N/A
California Office of Historical Preservation	СОНР	To be determined

Agency	Agency Abbreviation	Permits
State Water Resources Control Board	SWRCB	CWA 401 Water Quality Certification; NPDES Permit
California Independent Service	CAISO	Interconnection agreement
California Air Resources Board	CARB	Air Permit

Appendix C Example Agency Meeting Tracker

Date	Participants/ Agency	Торіс	Action Items	Outcomes	Points of Discussion and Notes
09/22/23	BOEM USCG District 11 EPA NOAA Integrated Ocean Observing System (IOOS) CSLC BSEE	Agency Communications Plan: Interagency Meeting Part 1	Add points of contacts	Update the ACP per verbal and written comments	Equinor/Project overview, discuss purpose of ACP
	CalEPA		P		